### INTERNATIONAL HYDROGRAPHIC ORGANIZATION

# INTERGOVERNMENTAL OCEANOGRAPHIC COMMISSION (of UNESCO)

# UNDERSEA FEATURE NAME PROPOSAL

(See IHO-IOC Publication B-6 and NOTE overleaf)

Note: The boxes will expand as you fill the form.

Name Proposed:	Taranui Seamount	Ocean or Sea:	South Pacific Ocean	

Geometry that best defines the feature (Yes/No) :						
Point	Line	Polygon	Multiple points	Multiple lines*	Multiple polygons*	Combination of geometries*
	•	χ				

\* Geometry should be clearly distinguished when providing the coordinates below.

	Lat. (e.g. 63°32.6'N)	Long. (e.g. 046°21.3'W)
	41°06.930'S (centre)	179°47.810'W (centre)
	41°07.533'S	179°52.233'W
	41°04.300'S	179°52.167'W
	41°02.983'S	179°49.317'W
	41°03.733'S	179°45.817'W
	41°05.483'S	179°42.633'W
Coordinates:	41°08.317'S	179°41.467'W
	41°11.750'S	179°44.717'W
	41°12.517'S	179°49.350'W
	41°12.100'S	179°53.567'W
	41°11.033'S	179°54.483'W
	41°09.517'S	179°52.883'W
	41°07.533'S	179°52.233'W

<b>D</b> 4	Maximum Depth:	2750 metres	Steepness :	
Feature Description:	Minimum Depth :	1500 metres	Shape :	Conical seamount
Description.	Total Relief :	1250 metres	Dimension/Size :	90 km <sup>2</sup>

#### **Associated Features:**

	Shown Named on Map/Chart:	
	Shown Unnamed on Map/Chart:	
Chart/Map References:	Within Area of Map/Chart:	Chart NZ 23 (INT 640)
		Chart NZ 14600 (INT 600)
		Chart NZ 14065 (INT 65)

<b>Reason for Choice of Name</b> (if a person, state how associated with the feature to be named):	The feature had been informally named Mobil Seamount. The NZGB's policy and its <i>Standard for Undersea Feature Names</i> , which are based on UNCSGN <sup>1</sup> resolution X/4, is to avoid names of commercial products or their manufacturer, institutions or organisations. The NZGB altered Mobil Seamount to Taranui Seamount and assigned it as an official undersea feature name on 22 June 2017. Taranui is the Māori name for the Caspian Tern, a particularly valued indigenous species of seabird.
--	---

<sup>1</sup> United Nations Conference on the Standardization of Geographical Names

Discovery Easter	Discovery Date:	1972
Discovery Facts:	Discoverer (Individual, Ship):	Mobil Oil Company

Supporting Survey Data, including	Date of Survey:	15 Jan - 8 May 1972
	Survey Ship:	MV Fred H. Moore
	Sounding Equipement:	Simrad EM120 (Nathaniel B. Palmer and RV Sonne), Seabeam2000 (RV Melville)
Track Controls:	Type of Navigation:	GPS
	Estimated Horizontal Accuracy, in nautical miles (M):	50 m
	Survey Track Spacing:	Full MBES coverage
	Supporting material can be submitted as Annex in analog or digital form.	

	Name(s):	Mr Mark Dyer (Chairperson of the NZGB) & Mr Adam Greenland (National Hydrographer)
	Date:	22 August 2017
	E-mail contact:	jremnant@linz.govt.nz
Proposer(s):	Organization and Address:	New Zealand Geographic Board PO Box 5501 Wellington 6145 New Zealand
	Concurrer (name, e-mail, organization and address):	Dr Vaughan Stagpoole <u>V.Stagpoole@gns.cri.nz</u> GNS Science PO Box 30 368 Lower Hutt 5040 New Zealand

	The New Zealand Geographic Board gazetted Taranui Seamount as an
Remarks:	official undersea feature name on 22 June 2017.

NOTE: This form should be forwarded, when completed:

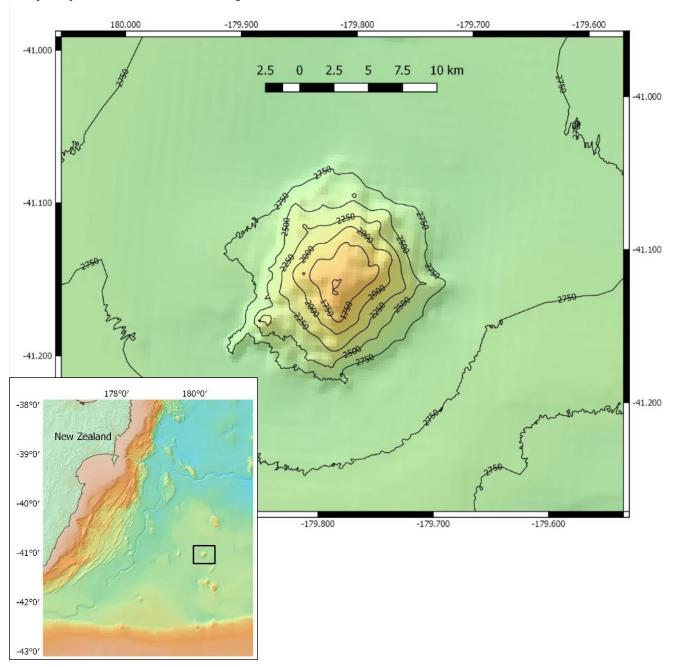
# a) If the undersea feature is located <u>inside the external limit</u> of the territorial sea: to your "National Authority for Approval of Undersea Feature Names" (see Publication B-6) or, if this does not exist or is not known, either to the IHO or to the IOC (see addresses below);

b) If at least 50 % of the undersea feature is located <u>outside the external limits</u> of the territorial sea:

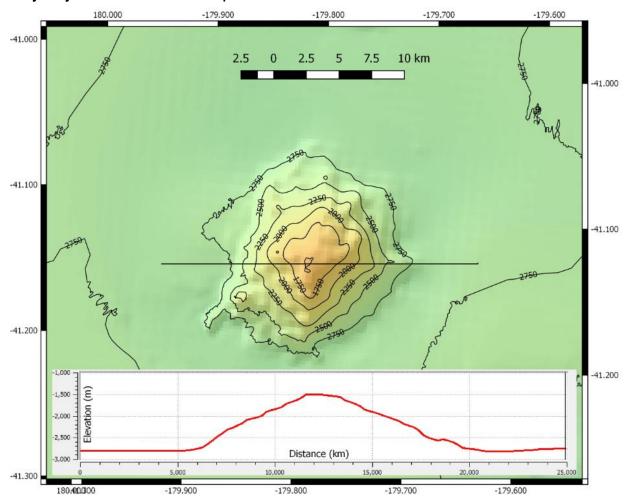
- to the IHO or to the IOC, at the following addresses :

International Hydrographic Organization (IHO)	Intergovernmental Oceanographic Commission (IOC)
4b, Quai Antoine 1er	UNESCO
B.P. 445	Place de Fontenoy
MC 98011 MONACO CEDEX	75700 PARIS
Principality of MONACO	France
Fax: +377 93 10 81 40	Fax: +33 1 45 68 58 12
E-mail: info@iho.int	E-mail: info@unesco.org
Web: <u>www.iho.int</u>	Web: <u>http://ioc-unesco.org/</u>

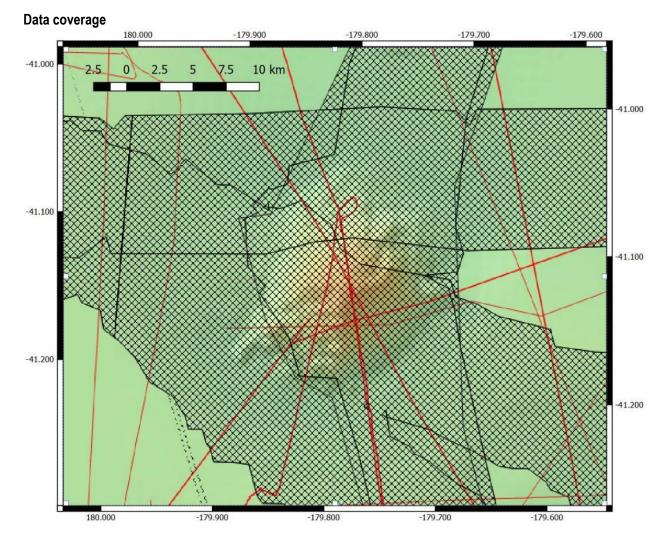
# Bathymetry contours on hillshade background



250m contours



Bathymetry of Taranui Seamount and profile of the feature. Summit elevation is 1500m



Data coverage Cross-hatch = multibeam bathymetry coverage Red = single beam bathymetry data