EU HOs in Mediterranean and Black Sea (MBS)

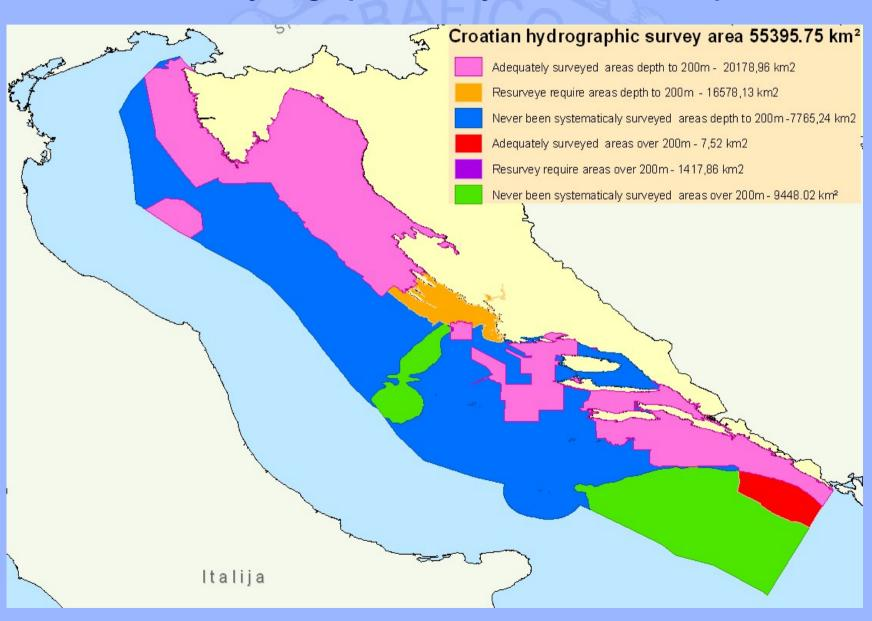


ROMANIA X

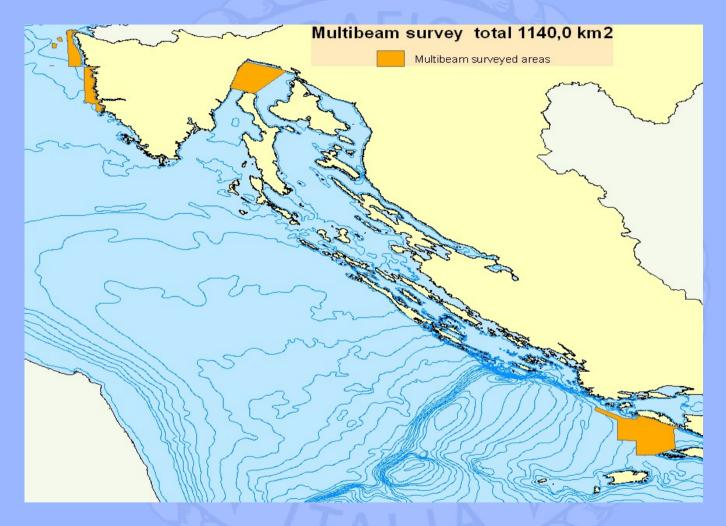


Croatia


Current status of hydrographic survey in acc. IHO C-55 pub. criteria



Croatia



COVERAGE AREA	Depth (m)	Area of interest km2	Surveyed multibeam km2	To be surveyed %
ADRIATIC SEA	<200	55 395,75	1140	97,94



The area to be covered is about 3 000 km² – calculated to 20 m C.L.

Possible joint /cooperation survey in **Adriatic Sea** IT-SLO-HR HR-MN

France



Total Area = 2900 Km^2

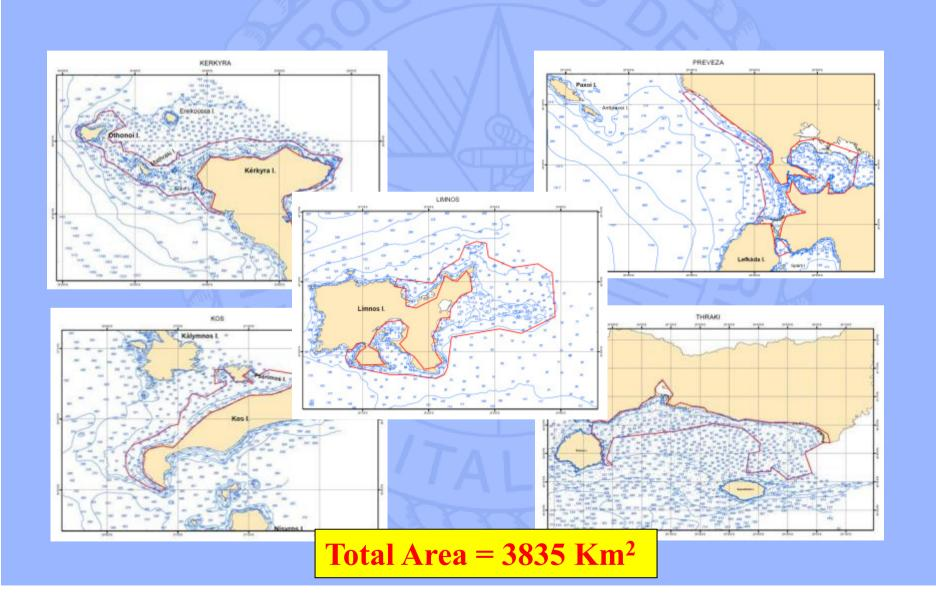
Regions to be surveyed	Area of interest (depths)	Already surveyed (km²)	To be surveyed (km²)	
Occitanie	0 to 10m (Lidar)	480	530	
	10 to 50m (MBES)	10	1750	
Provence-Alpes-Côte	0 to 30m (Lidar)	1170	1230	
d'Azur (PACA)	30 to 50m (MBES)	50	340	
Corsica	0 to 30-40m (Lidar)	Running 2018	970 running 2018	
	30 to 50m (MBES)		620running 2018	
Total			2900	

Greece

Greek Islands Archipelagos

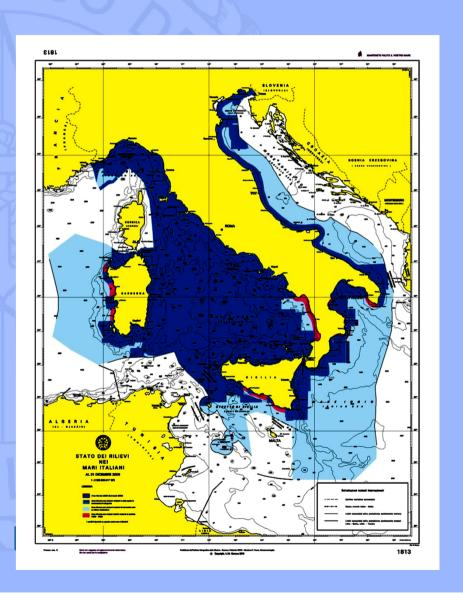
Suggested Areas	Depths	Surface(km²)	
Kerkyra	0 to 50m	365	
Preveza	0 to 50m	410	
Thraki	0 to 50m	2200	
Limnos	0 to 50m	625	
Kos	0 to 50m	235	

Greece



Italy

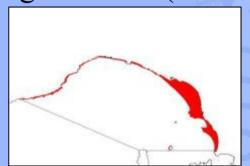
- □ Sea Area: 556.218 km²
- □ Coast line lenght: 7.800 km
- Explored area:
 - 2% to be surveyed (before 1920)
 - 48% to be surveyed with modern techniques (between 1920-1970)
 - 50% surveyed with modern techniques (after 1970 – Low density)

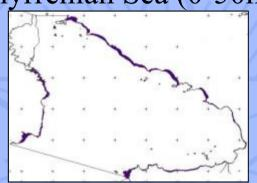


Italy

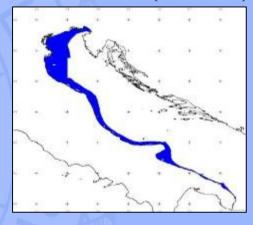
Total Area = 34.724 Km^2

Ligurian Sea (0-50m) Thyrrenian Sea (0-50m)





Adriatic Sea (0-50m)

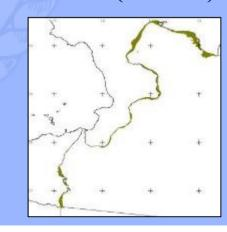


West Sardinian Sea (0-50m)



	COVERAGE AREA	Depth (m)	Area of Interest KMQ	Surveyed Multibeam KMQ	To be surveyed KMQ	To be surveyed %
	LIGURIAN SEA	0-20	1442	16.46	1425.54	98.8
		20-50	1546	12.28	1533.72	99.2
	TIRRHENIAN	0-20	2682	257.71	2424.29	90.4
	SEA	20-50	4131	213.4	3917.6	94.8
١	ADRIATIC SEA	0-20	6950	319.46	6630.54	95.4
		20-50	12040	61.41	11978.59	99.4
	IONIAN SEA	0-20	815	69.2	745.8	91.5
		20-50	1725	59.75	1665.25	96.5
	STRAIT OF	0-20	712	123	589	82.7
	SICILIA	20-50	1692	124	1568	92.6
	WEST	0-20	750	17.5	732.5	97.6
	MEDITERRAN EAN (SARDEGNA)	20-50	1583	70	1513	95.6

Ionian Sea (0-50m)

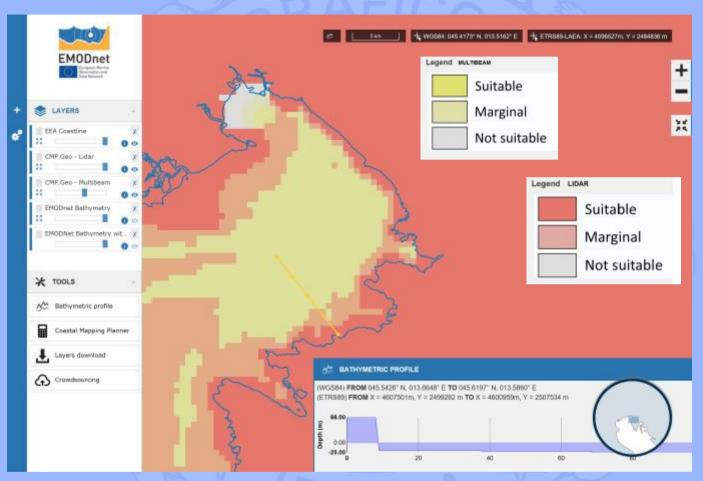


Romania



Enhance data density of 0-15m water depth region, but most probable it has to take into account an onshore buffer zone for Lidar surveying. GIS technology is used and the area to be covered is about 1500 km².

Slovenia



All Slovenian waters can be considered coastal. The area is rather small and shallow (average 17m). For this reason all the area should be covered with high resolution data. A 2 km buffer from coastline should be considered as priority area to be surveyed with high resolution data: approximately 92 km².



https://www.google.com/maps/d/viewer?mid=1Os6nnSbI7-IAGvdlYYqTgNK3mgI&ll=43.09973726849616%2C8.099400741210956&z=7

INTERREG VA Italy-Croatia

← Italy-Croatia

name

Italy-Croatia

Budget

There is a 51,346,091.00 budget for Priority Axis 2 and 70,475,027.00 for Piority Axis 3.

Coastal Mapping and Data in the Programme Coastal mapping activities are included in 2 different priority axis of the Programme:

- PRIORITY AXIS 2 - Safety and resilience - has 2 specific objectives with a coastal mapping and data dimension:

Specific Objective 2.1 - Improve the climate change monitoring and planning of adaptation measures tackling specific effects, in the cooperation area - will support actions:

- Aimed at improving the knowledge base, data and monitoring systems supporting adaptation capacity;
- Actions aimed at increasing the capacity for planning of adaptation measures

These actions could consist in setting up of common/ integrated/ harmonized monitoring and observing systems, model, spatial data infrastructures to improve the assessment and forecast capabilities, support the planning and design phase, promote the resilience to climate change

Specific Objective 2.2 - Increase the safety of the Programme area from natural and man-made disaster - will support activities aimed at:

- Improving monitoring of risks
- Increasing the management capacity of / prompt response to disasters



INTERREG VA Italy-France Marittimo

← France-Italie Maritime

name

France-Italie Maritime

Budget

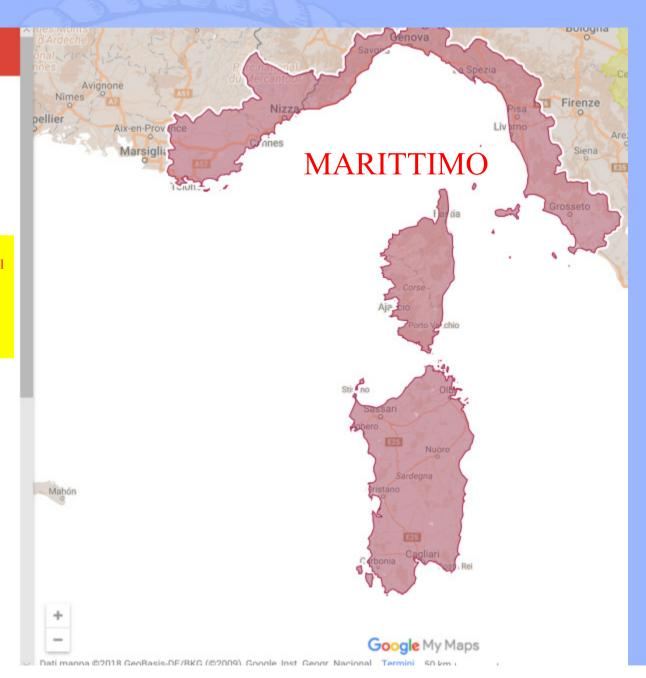
The ERDF contribution for Priority Axis 2 is 82900000 (48,88% of the ERDF for the Programme). The thematic objectives 2.1 and 2.2 share 44600000.

Coastal Mapping and Data in the Programme

Priority Axis 2 - Protection and valorization of natural and cultural resources and risk management - Improve the capacity of public institutions to anticipate and manage, jointly, certain specific risks arising from climate change: hydrological risk, particularly related to flooding, coastal erosion, fires.

In the framework of this specific objective, the Programme could support actions on:

- Governance: strengthening the skills of public actors on adaptation to risks and civil protection. I could result in:
- Joint action plans for adaptation to climate change in coastal areas, including enlargement, integration and exchange of good practice regarding the monitoring of natural hazards as well as exchanges between civil protection agencies, in accordance with the Bologna Charter and within the framework of Directive 2014/89 / EU on maritime spatial planning (construction of a network of collaboration between existing coastal observatories, quantitative monitoring of the state of phenomena erosion and risks of coastal flooding along coastlines, sustainable use of coastal sedimentary deposits and submarines).
- Joint emergency plans, including the exchange of



INTERREG VB – Adriatic and Ionian Sea

← Adriatic and Ionian

Name of the Cooperation Programme

Adriatic and Ionian

Budget

45.472.376 for the Priority Axis 2

Coastal Mapping and Data in the Programme

The Priority Axis 2 (Sustainable Region) has 2 Specific Objectives: 2.1 (Promote the sustainable valorisation and preservation of natural and cultural heritage as growth assets in the ADRION area) 2.2 (Enhance the capacity in transnationally tackling environmental vulnerability, fragmentation, and the safeguarding of ecosystem services in the ADRION area). The first one mainly looks at developping tourism related activities and aims to valorise the coasts and sea in the Region. The second specific objective offers opportunities for coastal mapping activities in the Region. It aims to contribute to increase availability of data and information for delivering evidencebased responses through interoperability and systematic monitoring. Among the actions listed by the programme that could be supported many are in relation with mapping activities, such as:

- Enhancement and complement of transnational frameworks and platforms for the interoperability of existing databases, promotion of data availability, observatory functions and the integration of management approaches (hazard and risk assessment, planning methodologies, management plans, sustainability and adaptation assessments etc.) especially in coordination with the EU Civil Protection Mechanism and related IPA initiatives on civil



INTERREG VB – Mediterranean

← Mediterranean

Name of the Cooperation Programme

Mediterranean

Budget

89.729.012 for the Priority Axis 3 which represents 34% of the Budget of the Programme

Coastal Mapping and Data in the Programme

Priority Axis 3 - Protecting and promoting
Mediterranean natural and cultural resources - has 2
Specific ojectives 3.1 (Strenghtening the sustainable
development of the coastal and maritime tourism in
the Mediterranean) and 3.2 (Preserving biodiversity and
natural ecosystems by reinforcing management
measures and developing the network of protected
areas). This second objective aims to define common
approaches and strategies at transational level. It will
imply to study and map specific categories of
ecosystems and the main threats they face in order to
enhance their management and protection.

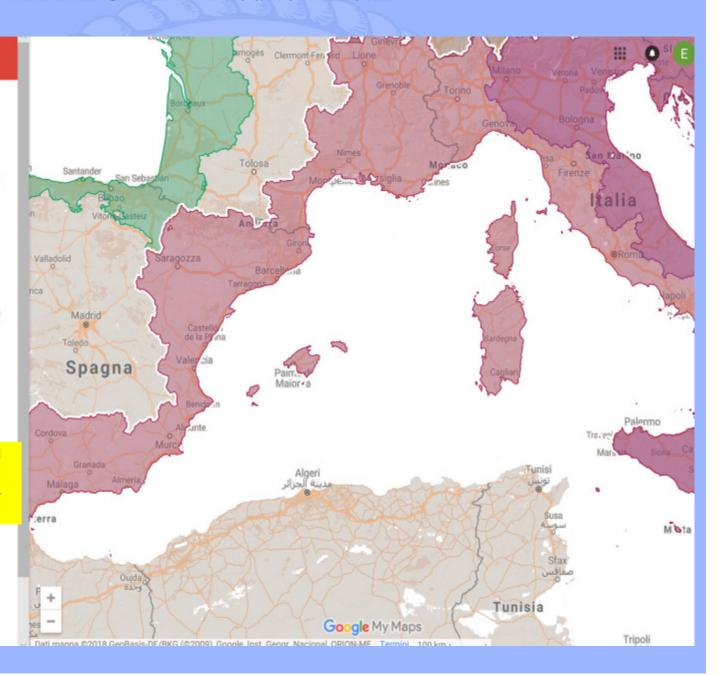
INTERREG VB – Mediterranean Activities related to coastal data and mapping

The 3 other priorities of the programme will need coastal data and mapping in order to reach some of their objectives:

Priority Axis 1 - Smart and Sustainable Growth - covers blue growth related activities (with an extented approach including the whole spectrum of maritime activities).

Piority Axis 2 looks at the energy in the Mediterranean, including marine renewable energies which will be supported in the energy mix strategies.

Delante, Auto A. Communication of the Advantagement

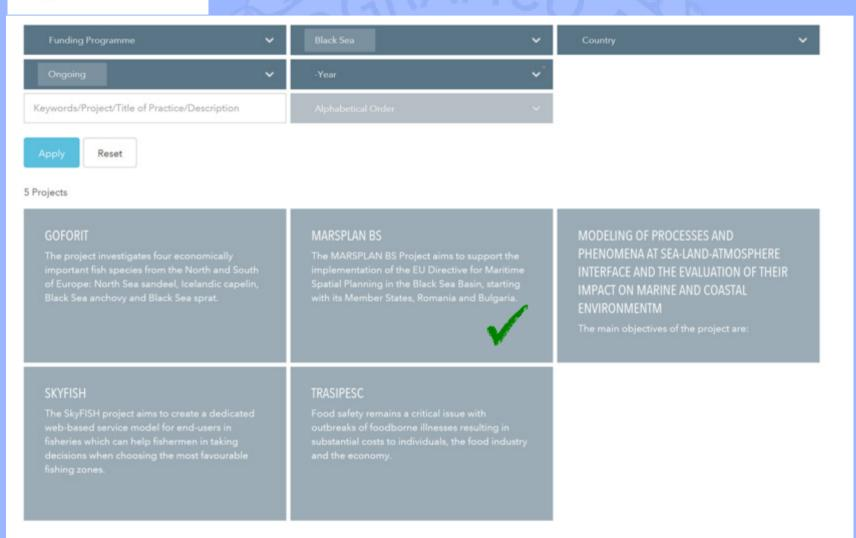


Maritime Spatial Planning (MSP)

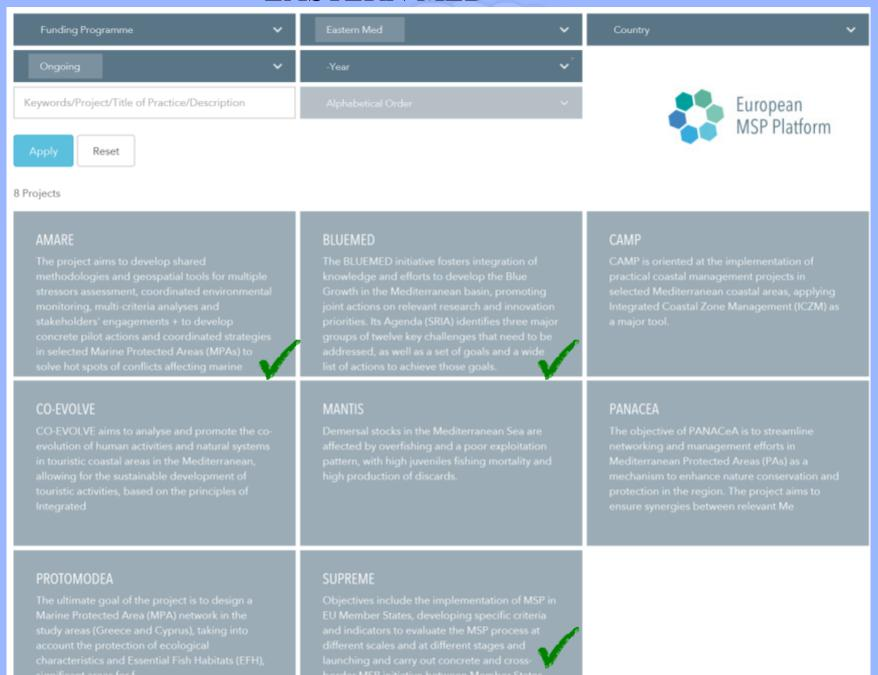
http://www.msp-platform.eu/msp-practice/msp-projects



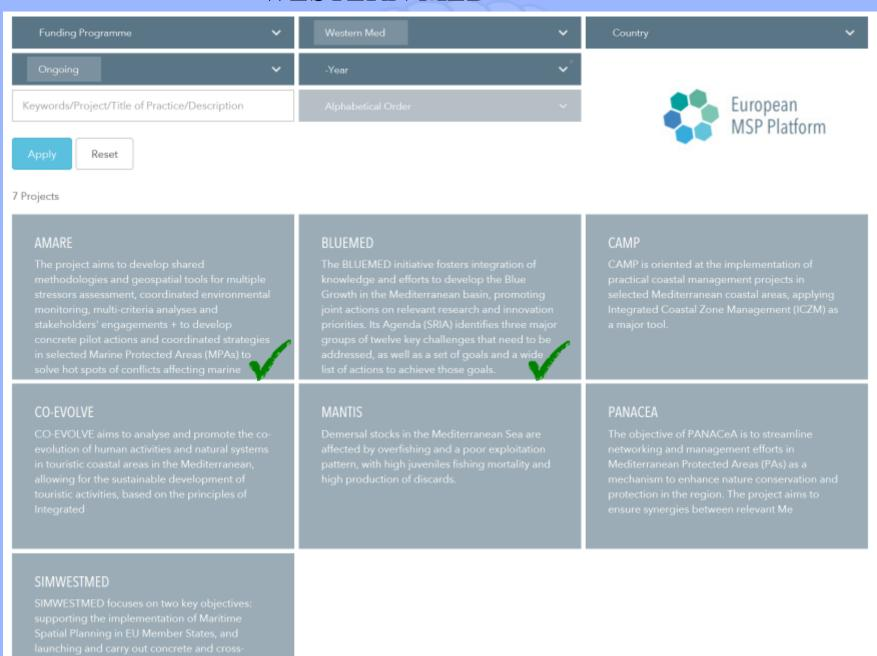
BLACK SEA



EASTERN MED



WESTERN MED



ADRION.HINTECOS

(HUMAN IMPACTS ON SEA-FLOOR INTEGRITY AND ECOSYSTEMS IN THE ADRIATIC-IONIAN SEAS)



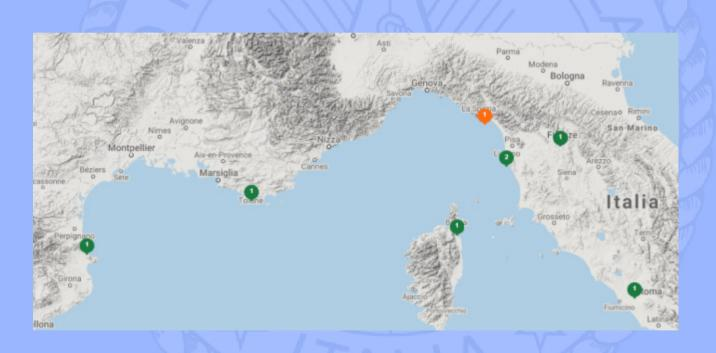
Submission by the end of March



ADRION covers eight Partner States, of which four are EU Member States (Croatia, Greece, Italy and Slovenia), three are candidate countries (Albania, Montenegro, Serbia) and one is a potential candidate country (Bosnia and Herzegovina). The geographical area of each Partner State covers its national territory except for Italy, where programme area covers 12 regions and 2 provinces.

2014 - 2020 INTERREG V-A Italy - France (Maritime)

IMPACT Project – Port Impact on Protected Marine Areas: Cooperative Cross-Border Actions



AMARe (ACTION FOR MARINE PROTECTED AREAS)



Status Ongoing Completion Year 2019

COUNTRIES

France Greece Italy Malta Spain

