Marine spatial planning tool

Njål Tengs Abrahamsen – Norwegian Hydrographic Service Bruxelles 2018.02.27







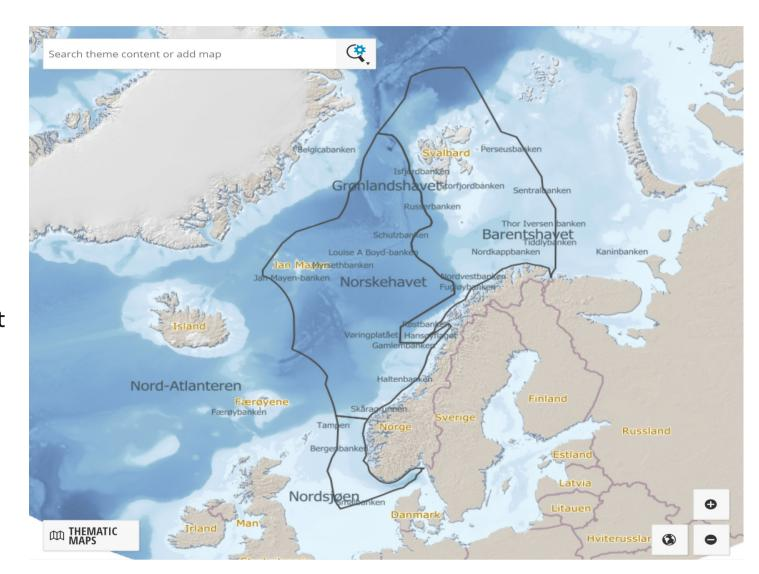






Inter-ministerial steeringcomitee:

- Ministry of Climate and Environment
- Ministry of Labour and Social Affairs
- Ministry of Finance
- Ministry of Justice and Public Safety
- Ministry of Local Government and Modernisation
- Ministry of Trade, Industry and Fisheries
- Ministry of Petroleum and Energy
- Ministry of Transport and Communications
- Ministry of Foregin Affairs





Project group:

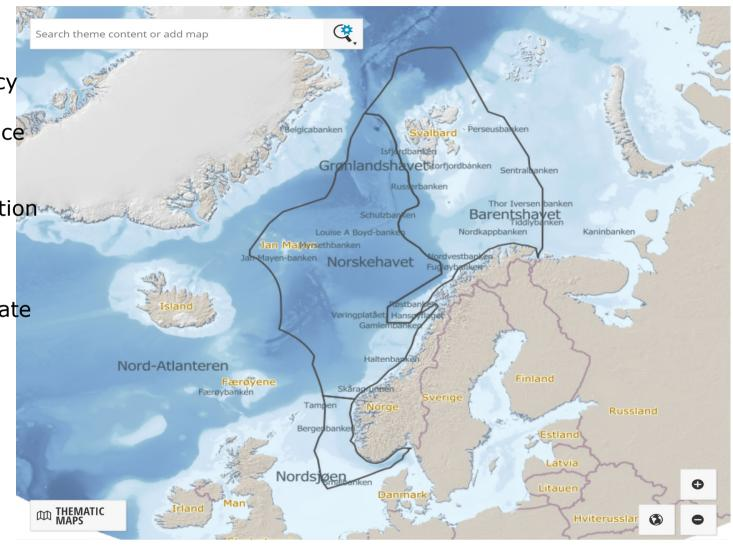
 Norwegian Environment Agency User stories

 Norwegian Hydrographic Service Data and services geoNorge.no

Norwegian Coastal Administration
 Map client

Norwegian Petroleum Directorate

Directorate of Fisheries





Mandate:

Develop the overall academic basis for updates and revisions of the management plans for the Barents Sea - Lofoten, the North Sea and the North Sea - Skagerrak. The work will be done in cooperation with the Monitoring Group.

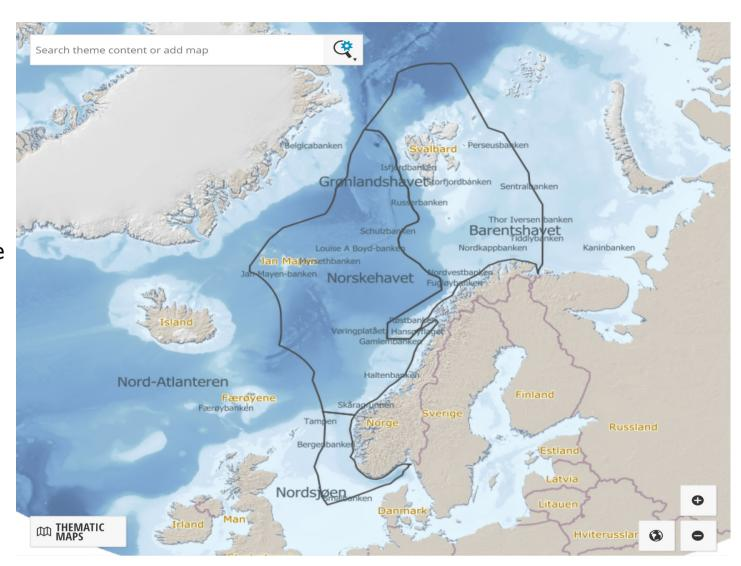
The academic basis shall contain a summary of the environmental status of the marine area and provide a description of changes and trends for:

- environmental condition and overall load
- particularly valuable and vulnerable areas
- industry activity, current and future land use and needs, and impact on the environment and other industries
- value creation of the sea-based industries and the foundation for value creation (ecosystem services)
- risk and emergency response to acute pollution
- knowledge requirements
- implementation of measures in previous management plans that have been added to participating institutions in the Professional Forum, and assess the impact of these measures.



Marine data owners:

- Norwegian Mapping Authority
- Institute for Marine Research
- Norwegian Geological Survey
- Directorate of Fisheries
- Norwegian Environment
 Agency
- Norwegian Institute for Nature Research
- Norwegian Polar Institute
- SEAPOP (Seabird populations programme)
- Norwegian Coastal Administration
- Norwegian Petroleum Directorate
- Norwegian Water Resources and Energy Directorate
- Norwegian Radiation
 Protection Authority
 Kartverket



Search

Search

Topics ∨

Documents >

What's new >

Ministries >

The Government ~

You are here: Home • Documents • White papers • Report No. 8 to the Storting (2005–2006)

⇔ Share/Send

⇔ Print

Report No. 8 to the Storting (2005–2006)

Integrated Management of the Marine Environment of the Barents Sea and the Sea Areas off the Lofoten Islands

Report No. 8 to the Storting (2005–2006)

Integrated Management of the Marine Environment of the Barents Sea and the Sea Areas off the Lofoten Islands

Recommendation of 31 March 2006 by the Ministry of the Environment, approved in the Counsil of State the same day.

Ministry of Climate and Environment

TOPIC

Biodiversity

Svalbard and the Polar Areas

RELATED

- Opening speech at the workshop "Arctic Coastal Zones at Risk"
- New Monitoring of the Marine Environment in the North





ENVIRONMENT > TOPICS > MARINE AND COASTAL WATERS

ENTER SEARCH TERM HERE



Barents Sea-Lofoten area

Published 26.02.2013 by Norwegian Environment Agency

<u>Lag rapport</u> <u>Les på norsk</u>



The Barents Sea is one of the world's most productive sea areas, supporting varied benthic communities and large populations of fish, seabirds and marine mammals. It is still clean and rich in resources, but is under pressure from human activity, climate change and acidification.

JUMP TO:

STATE

IMPACT

PRESSURE

RESPONSE







Search for map data





MAPS NEWS INFRASTRUCTURE FOR DEVELOPERS

Geonorge ► Map Catalogue

Map Catalogue

Here is an overview of data sets in Geonorge with information about available formats, associated services and APIs.

All map data 4545	Dataset 3409	Service 894	Application 231				
TITLE		DATA OWNER			OPEN DATA	MAP	DOWN- LOAD
► Administrative un	its						
Administrative units municipalities			Norwegian Mapping Authority		T	Q	
Address point single	Nor	Norwegian Mapping Authority			9		
Species of national priority		Nor	Norwegian Environment Agency			9	₽
➤ Cultural heritage							
Cultural heritage - Fi	Dire	Directorate for Cultural Heritage			9	\\	

FILTER SEARCH ON:

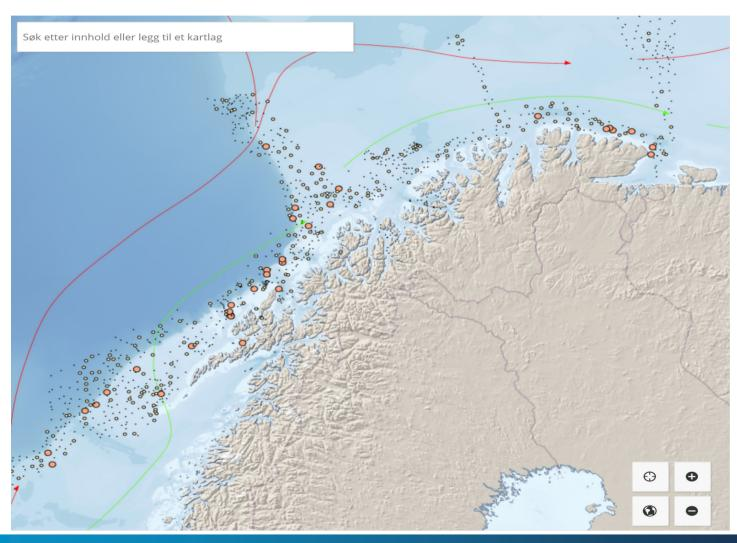
- ▶ Topic
- ► Cooperation and laws
- ► Area
- ▶ Distribution form
- ▶ Organization
- ► Access to data

PAGES

Map Catalogue - main page Departmental overview

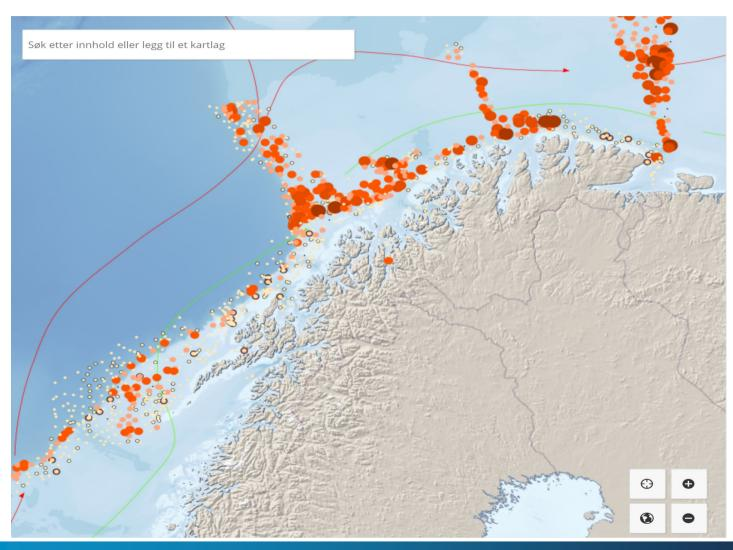


Marine litter






Trawl tracks





Marine Infrastructure Norway Data Sharing MINDS





«One stop shop for Petroleum & New Energy **GIS** Infrastructure Data on NCS»





2018 - 2019

- Map client in English
- INSPIRE
- WCS/WPS/SOS
- Services delivered in English
- WHY?
 - Basin approach!
 - Collaboration with private sector

Thank you for your attention

njal.tengs.abrahamsen@kartverket.no

www.kartverket.no



Kartverket https://kart.barentswatch.net/utviklingsmodell Søre Vaulen in Herøy municipality at søre Sunnmøre. Photo: Eiliv Leren / DTM: Kartverket